# Brummel Land Company

Farm and Commercial Real Estate 9947 E 1600 North Rd • Pontiac, Illinois 815-674-3006

# **Full House Limited Partnership Farm**

## **Troy Township**

### Will County, IL

### \$39,000/acre or \$3,120,000

#### <u>Size</u>

80 acres +/-

#### PIN #'s / Legal Description / Acres

Parcel ID 05-06-06-300-002-0000 – THE SW FRACT'L 1/4 (EX THE N 40 ACRES) OF SEC. 6, T35N-R9E. 8-21-70 PET A/D/A: THAT PRT OF THE SW1/4 OF SEC. 6, LYG S OF THE N 40 ACRES OF SD SEC. – 80 acres

#### Location

The farm is located adjacent to Joliet & Shorewood's South West side, on the corner of Black and County Line roads.

#### Improvements

There are no improvements on this parcel.

#### <u>Taxes</u>

Total Property Tax \$4124.54 or \$51.56 /acre

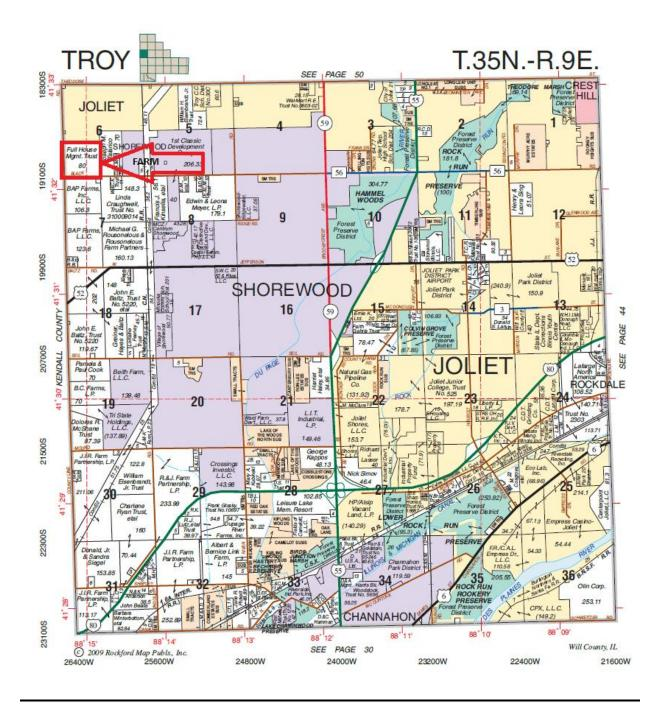
#### <u>Soils</u>

This farm has a 119.5 PI and is predominantly Elliot / Ashkum soils.

#### **Comments**

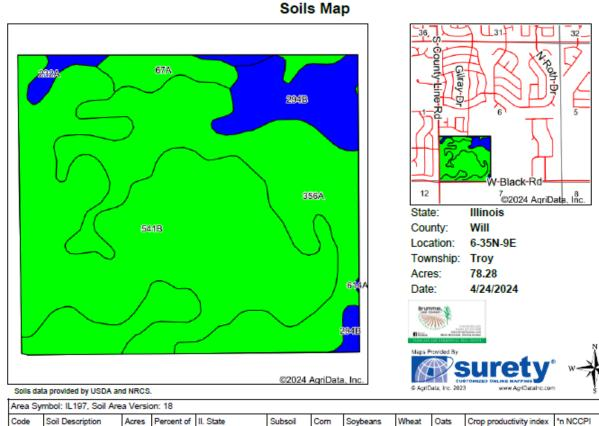
**LOCATION LOCATION LOCATION!!!** This farm is surrounded by progress! This is a chance to buy a farm that you can see come to its highest and best use, and still farm a great farm in the meantime. Often we get asked if we have any farms available in the path of progress and it doesn't get any more in the path than this! Take a look and visit the Village of Shorewood's website for their comprehensive plan for the area.  $\rightarrow$ 

https://www.shorewoodil.gov/departments/community\_development\_department/planning\_\_\_zoning\_division/comprehensive\_plan\_2023\_\_\_other\_planning\_documents/comprehensive\_plan.php



Aerial Map





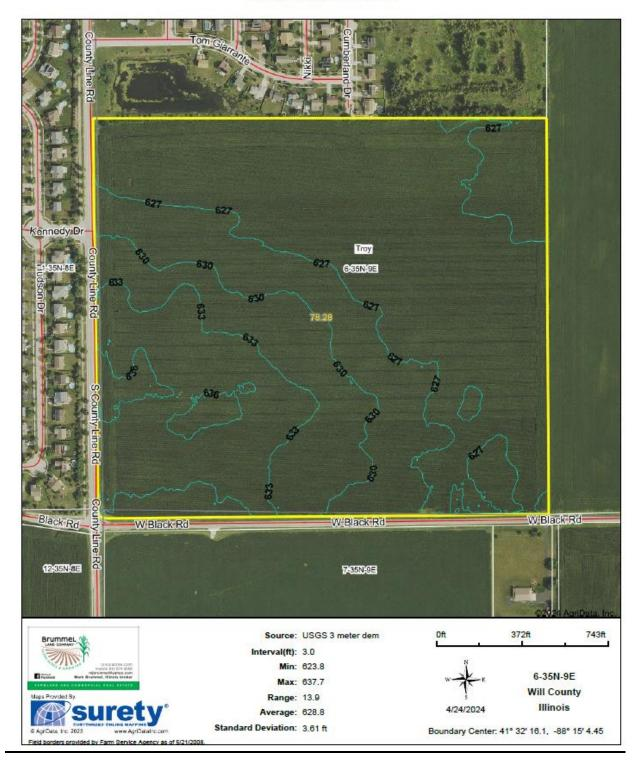
	11001.12107,001740	a versio	511. TO								
Code	Soil Description	Acres	Percent of field	II. State Productivity Index Legend	Subsoil rooting a	Com Bu/A	Soybeans Bu/A	Wheat Bu/A	Oats Bu/A b	Crop productivity index for optimum management	'n NCCPI Soybeans
"541B	Graymont silt loam, 2 to 5 percent slopes	38.17	48.8%		FAV	**181	**56	**70	"93	**133	73
**356A	Elpaso silty clay loam, 0 to 2 percent slopes	28.48	36.4%		FAV	**195	**63	**66	**102	**144	80
"294B	Symerton silt loam, 2 to 5 percent slopes	7.40	9.5%		FAV	**177	**55	**68	"91	**130	68
**67A	Harpster silty clay loam, 0 to 2 percent slopes	2.80	3.6%		FAV	**182	**57	**68	**89	**133	79
"232A	Ashkum silty clay loam, 0 to 2 percent slopes	1.43	1.8%		FAV	**170	**56	**65	**85	**127	60
	•			Weight	ed Average	185.6	58.5	68.2	95.8	136.6	*n 75.1

Table: Optimum Crop Productivity Ratings for Illinois Soil EFOTG are sourced from Bulletin 811 calculated Map Unit Base Yield Indices, and adjusted (Adj) for slope, erosion, flooding, and surface texture. Publication Date: 02-08-2023 Crop yields and productivity (B811 EFOTG) are maintained at the following USDA web site: 2023 Illinois Soil Productivity and Yield Indices:

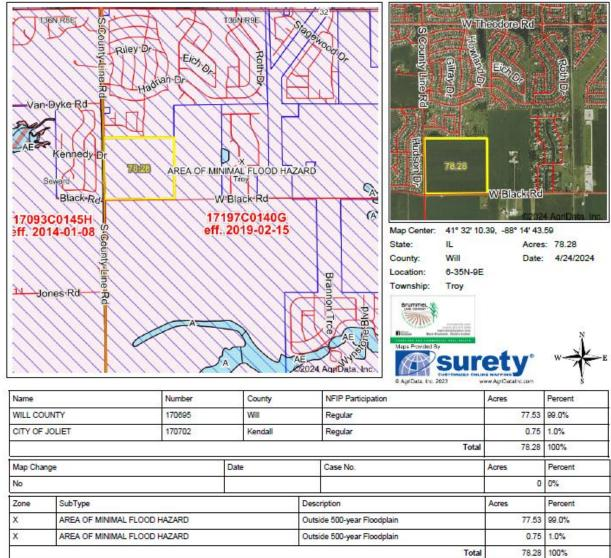
https://efotg.sc.egov.usda.gov/#/state/IL/documents/section=2&folder=52809
\*\* Base indexes from Bulletin 811 adjusted for slope, erosion, flooding, and surface texture according to the II. Soils EFOTG

b Soils in the southern region were not rated for oats and are shown with a zero "0". "n: The aggregation method is "Weighted Average using all components"

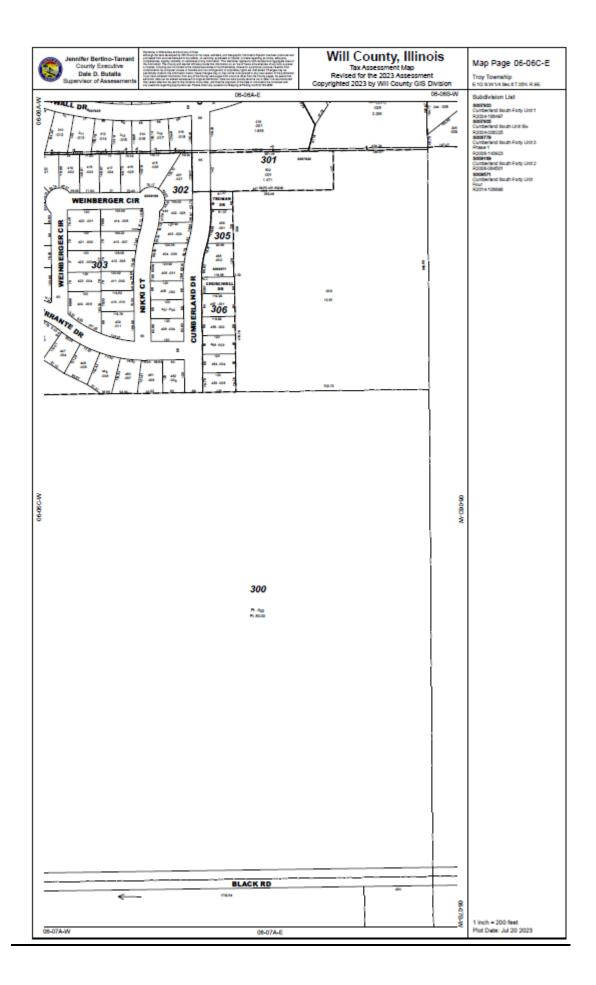
#### **Topography Contours**



#### **FEMA Report**



		de la constante						
						Total	78.28	100%
Map Change		Date		Case No.		Acres	Percent	
No							0	0%
Zone	SubType		Description			Acres	Percent	
Х	AREA OF MINIMAL FL	OOD HAZARD	Outside 500-year Floodplain		77.53	99.0%		
Х	AREA OF MINIMAL FLOOD HAZARD			Ou	tside 500-year Floodplain	0.75	1.0%	
				10		Total	78.28	100%
Panel				Effective Date			Acres	Percent
17197C0140G			2/15/2019			78.28	100%	
				70.		Total	78.28	100%







# **Taxing Bodies**

FUND	FUND	# CONTACT PERSON	ADDRESS	CITY
FOREST PRESERVE DIST OF WILL COUNTY	006	LISA LUKASEVICH	17540 W LARAWAY RD	JOLIET IL 60433- 8451
JOLIET JUNIOR COLLEGE DIST. 525	655	JEFF HEAP	1215 HOUBOLT ROAD	JOLIET IL 60431- 8938
JOLIET TWP HIGH SCHOOL DIST 204	635	ILANDUS HAMPTON	300 CATERPILLAR DR	JOLIET IL 60436
SHOREWOOD TROY LIBRARY DIST	963	JENNIFER CISNA MILLS	650 DEERWOOD DR	SHOREWOOD IL 60404
TROY FIRE DISTRICT	418	GEORGE MUENTNICH	700 COTTAGE ST RT 59	SHOREWOOD IL 60404
TROY SCHOOL DISTRICT 30-C	605	TREVOR MOORE	5800 W THEODORE	PLAINFIELD IL 60586
TROY TWP ROAD FUNDS	235	JENNIFER DYLIK	25448 SEIL ROAD	SHOREWOOD IL 60431
TROY TWP TOWN FUNDS	233	JENNIFER DYLIK	25448 SEIL ROAD	SHOREWOOD IL 60404
WILL CO. PUBLIC BLDG. COMM.	011	JOE WARD	3200 WEST MCDONOUGH ST	JOLIET IL 60431
WILL COUNTY TAX FUNDS	999	TIMOTHY BROPHY	302 N CHICAGO ST	JOLIET IL 60432- 4059

×

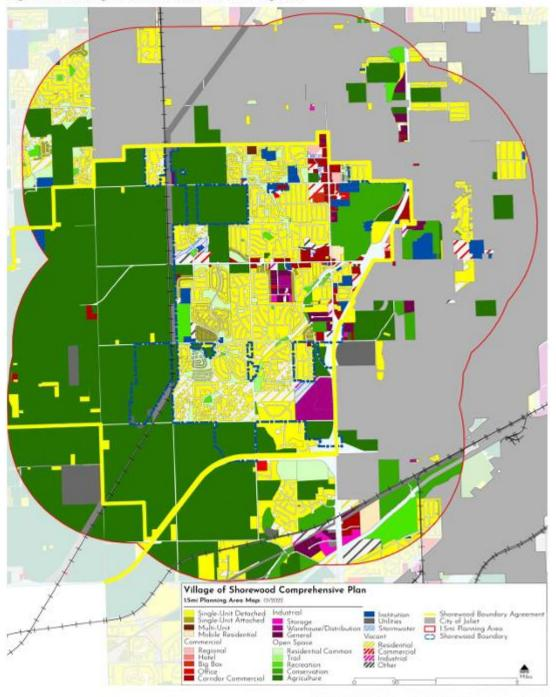


Figure 14: Existing Land Use & 1.5 Mile Planning Area

SHOREWOOD COMPREHENSIVE PLAN UPDATE | 39



<sup>i</sup> <sup>i</sup> <sup>i</sup> This farm information is offered by Brummel Land Company, information is believed accurate but not warranted. Lines are drawn using online tools and are approximate.