Brummel Land Company

Farm and Commercial Real Estate
9947 E 1600 North Rd • Pontiac, Illinois
815-674-3006

Full House Limited Partnership Farm

Troy Township
Will County, IL
\$39,000/acre or \$3,120,000

<u>Size</u>

80 acres +/-

PIN #'s / Legal Description / Acres

Parcel ID 05-06-06-300-002-0000 – THE SW FRACT'L 1/4 (EX THE N 40 ACRES) OF SEC. 6, T35N-R9E. 8-21-70 PET A/D/A: THAT PRT OF THE SW1/4 OF SEC. 6, LYG S OF THE N 40 ACRES OF SD SEC. – 80 acres

Location

The farm is located adjacent to Joliet & Shorewood's South West side, on the corner of Black and County Line roads.

Improvements

There are no improvements on this parcel.

<u>Taxes</u>

Total Property Tax \$4124.54 or \$51.56 /acre

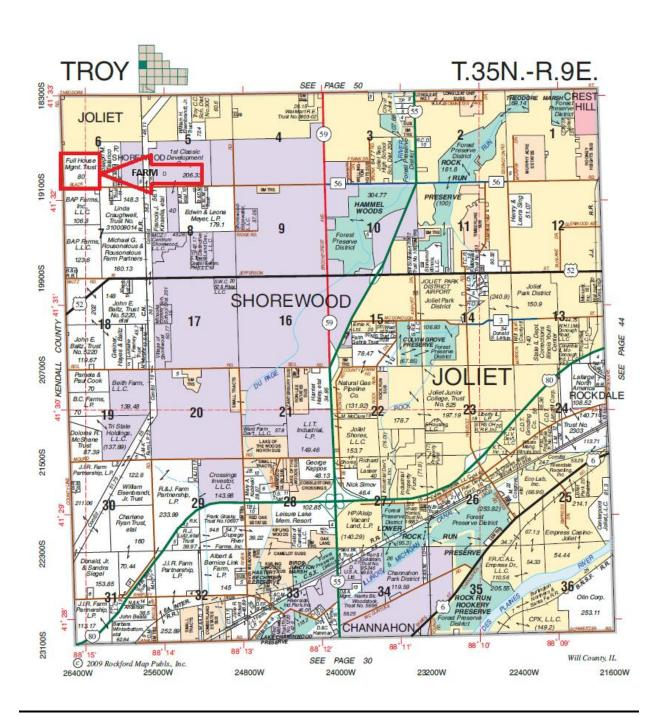
Soils

This farm has a 119.5 PI and is predominantly Elliot / Ashkum soils.

Comments

LOCATION LOCATION!!! This farm is surrounded by progress! This is a chance to buy a farm that you can see come to its highest and best use, and still farm a great farm in the meantime. Often times we get asked if we have any farms available in the path of progress and it doesn't get any more in the path than this! Take a look and visit the Village of Shorewood's website for their comprehensive plan for the area. ->

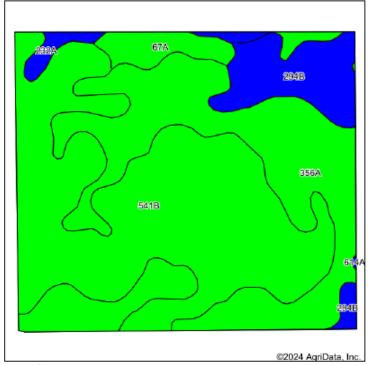
https://www.shorewoodil.gov/departments/community_development_department/planning___zoning_division/comprehensive_plan_2023___other_planning_documents/comprehensive_plan.php



Aerial Map



Soils Map





State: Illinois County: Will 6-35N-9E Location: Township: Troy 78.28 Acres: Date: 4/24/2024







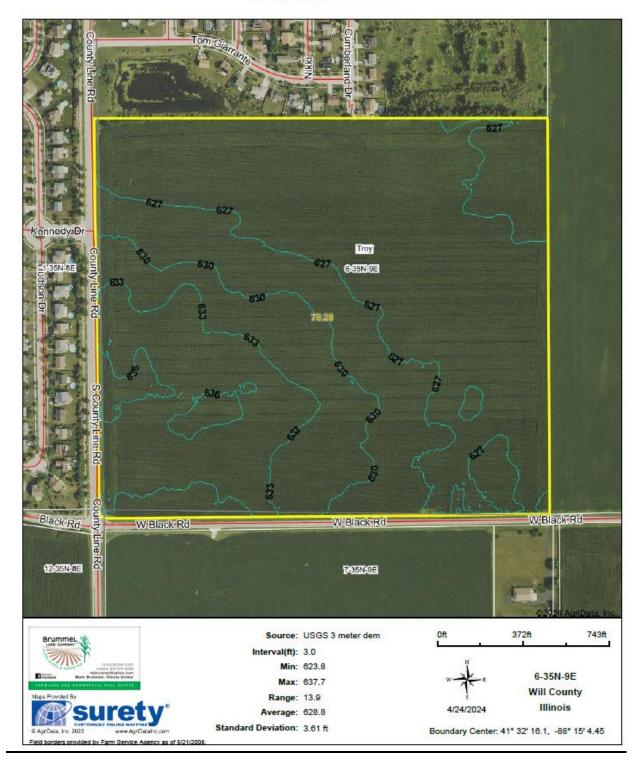
Area Symbol: IL197, Soil Area Version: 18											
Code	Soil Description	Acres	Percent of field	II. State Productivity Index Legend	Subsoil rooting a	Com Bu/A	Soybeans Bu/A	Wheat Bu/A	Oats Bu/A b	Crop productivity index for optimum management	*n NCCPI Soybeans
"541B	Graymont silt loam, 2 to 5 percent slopes	38.17	48.8%		FAV	**181	**56	**70	"93	**133	73
"356A	Elpaso silty clay loam, 0 to 2 percent slopes	28.48	38.4%		FAV	**195	**63	**66	**102	**144	80
"294B	Symerton silt loam, 2 to 5 percent slopes	7.40	9.5%		FAV	**177	**55	**68	"91	**130	68
**87A	Harpster silty clay loam, 0 to 2 percent slopes	2.80	3.6%		FAV	**182	**57	**68	**89	**133	79
**232A	Ashkum silty clay loam, 0 to 2 percent slopes	1.43	1.8%		FAV	**170	**56	**65	**85	**127	60
Weighted Average						185.6	58.5	68.2	95.8	136.6	*n 75.1

Table: Optimum Crop Productivity Ratings for Illinois Soil EFOTG are sourced from Bulletin 811 calculated Map Unit Base Yield Indices, and adjusted (Adj) for slope, erosion, flooding, and surface texture. Publication Date: 02-08-2023
Crop yields and productivity (B811 EFOTG) are maintained at the following USDA web site: 2023 Illinois Soil Productivity and Yield Indices:

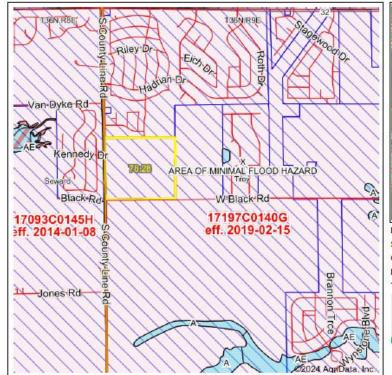
https://efotg.sc.egov.usda.gov/#/state/IL/documents/section=2&folder=52809
** Base indexes from Bulletin 811 adjusted for slope, erosion, flooding, and surface texture according to the II. Soils EFOTG

b Soils in the southern region were not rated for oats and are shown with a zero "0". "n: The aggregation method is "Weighted Average using all components"

Topography Contours



FEMA Report





Map Center: 41° 32' 10.39, -88° 14' 43.59

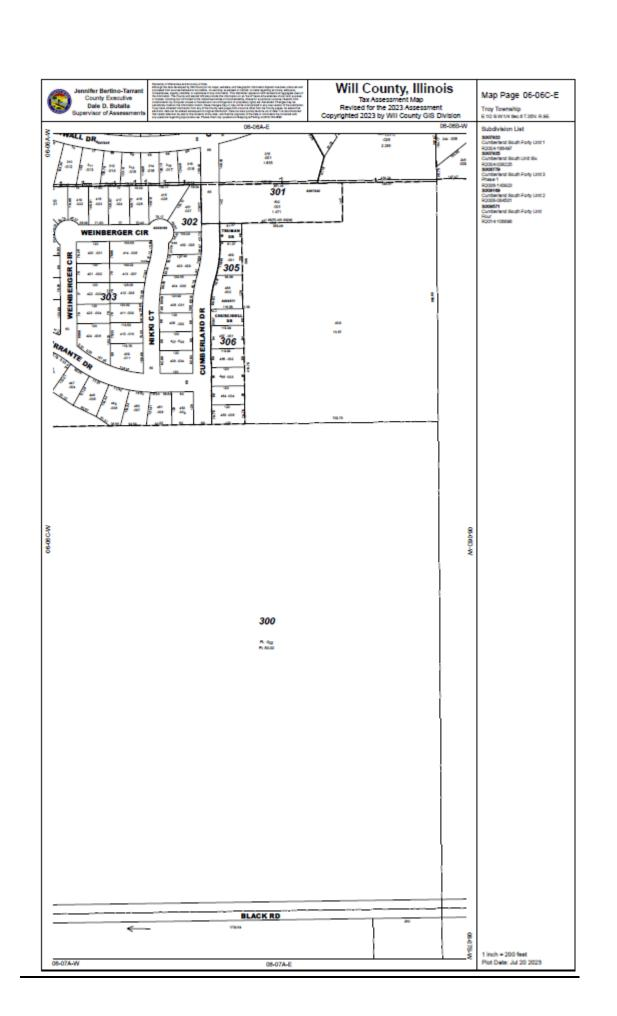
State: IL Acres: 78.28 Will County: Date: 4/24/2024

6-35N-9E Location: Township: Troy





Name Number WILL COUNTY 170895		Number			NFIP Participation Regular		Acres 77,53	Percent 99.0%
		170695						
CITY OF JOLIET 170702			Kendall		Regular		0.75	1.0%
		8.5	**			Total	78.28	100%
Map Change			Date		Case No.		Acres	Percent
No							0	0%
Zone	SubType	/11/			Description		Acres	Percent
X	AREA OF MINIMAL FL	AREA OF MINIMAL FLOOD HAZARD			Outside 500-year Floodplain			99.0%
X	AREA OF MINIMAL FLOOD HAZARD			Outside 500-year Floodplain			0.75	1.0%
				`	•	Total	78.28	100%
Panel Eff			Effective Date	Effective Date		Acres	Percent	
17197C0140G			2/15/2019			78.28	100%	
				18		Total	78.28	100%







Taxing Bodies

FUND	FUND#	CONTACT PERSON	ADDRESS	CITY
FOREST PRESERVE DIST OF WILL COUNTY	006	LISA LUKASEVICH	17540 W LARAWAY RD	JOLIET IL 60433- 8451
JOLIET JUNIOR COLLEGE DIST, 525	655	JEFF HEAP	1215 HOUBOLT ROAD	JOLIET IL 60431- 8938
JOLIET TWP HIGH SCHOOL DIST 204	635	ILANDUS HAMPTON	300 CATERPILLAR DR	JOLIET IL 60436
SHOREWOOD TROY LIBRARY DIST	963	JENNIFER CISNA MILLS	650 DEERWOOD DR	SHOREWOOD IL 60404
TROY FIRE DISTRICT	418	GEORGE MUENTNICH	700 COTTAGE ST RT 59	SHOREWOOD IL 60404
TROY SCHOOL DISTRICT 30-C	605	TREVOR MOORE	5800 W THEODORE	PLAINFIELD IL 60586
TROY TWP ROAD FUNDS	235	JENNIFER DYLIK	25448 SEIL ROAD	SHOREWOOD IL 60431
TROY TWP TOWN FUNDS	233	JENNIFER DYLIK	25448 SEIL ROAD	SHOREWOOD IL 60404
WILL CO. PUBLIC BLDG. COMM.	011	JOE WARD	3200 WEST MCDONOUGH ST	JOLIET IL 60431
WILL COUNTY TAX FUNDS	999	TIMOTHY BROPHY	302 N CHICAGO ST	JOLIET IL 60432- 4059

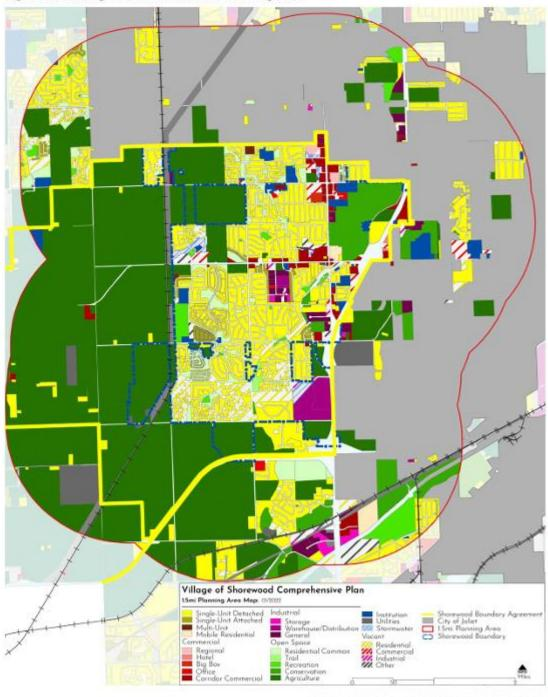


Figure 14: Existing Land Use & 1.5 Mile Planning Area





Find us on Facebook

10 000 acres.com mobile 815 674 3006

mjbrummel@yahoo.com Mark Brummel, Illinois broker

FARMLAND AND COMMERCIAL REAL ESTATE