Brummel Land Company

Farm and Commercial Real Estate
9947 E 1600 North Rd • Pontiac, Illinois
815-674-3006

Herscher Farm

Champaign County, IL \$19,500/acre or \$3,181,815

<u>Size</u>

163.17 acres +/-

PIN #'s / Legal Description / Acres / Tax amount

Parcel ID 14-03-10-400-001 - SE 1/4 Section 10 /163.17 acres / Tax = \$5445.58

Location

The farm is located about 1 mile Southwest of Ludlow IL.

Improvements

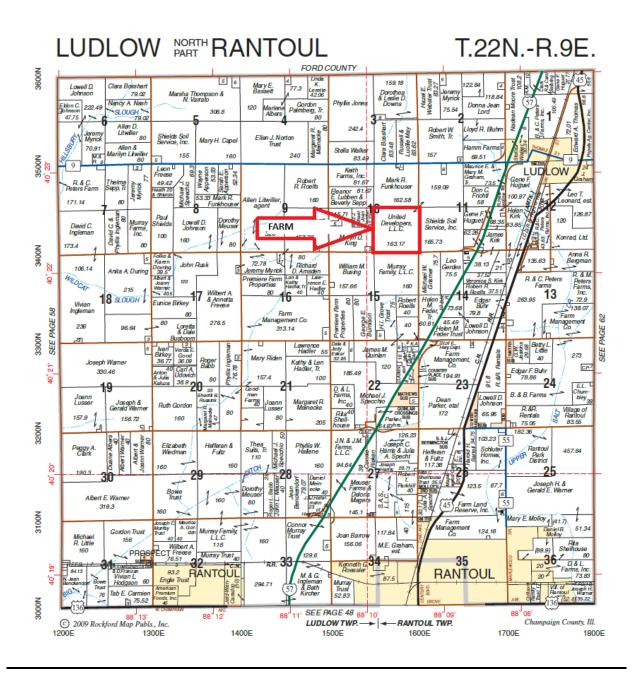
The farm has 3 grain bins, all new pattern tile installed and a new center pivot for irrigation.

Taxes

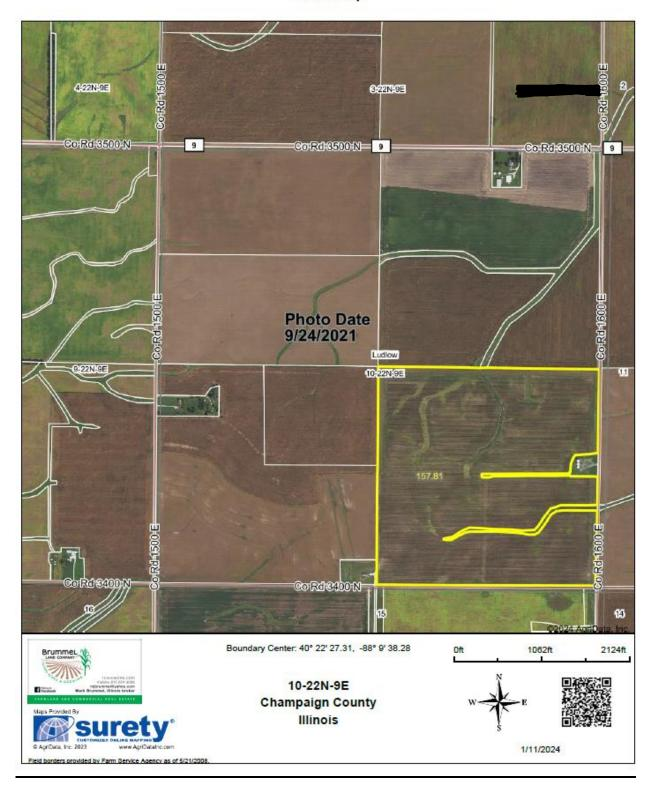
Total Property Tax = \$4124.54 or \$25.28 /acre

<u>Soils</u>

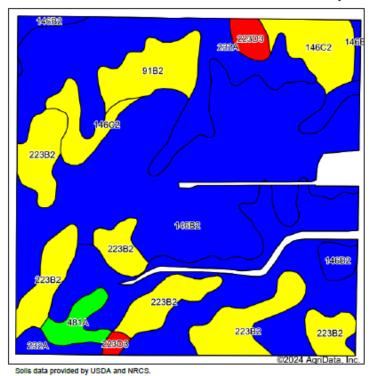
This farm has a 119.5 PI, and is predominantly Elliot / Ashkum soils




Aerial Map



Soils Map





State: Illinois
County: Champaign
Location: 10-22N-9E
Township: Ludlow
Acres: 157.81
Date: 1/11/2024

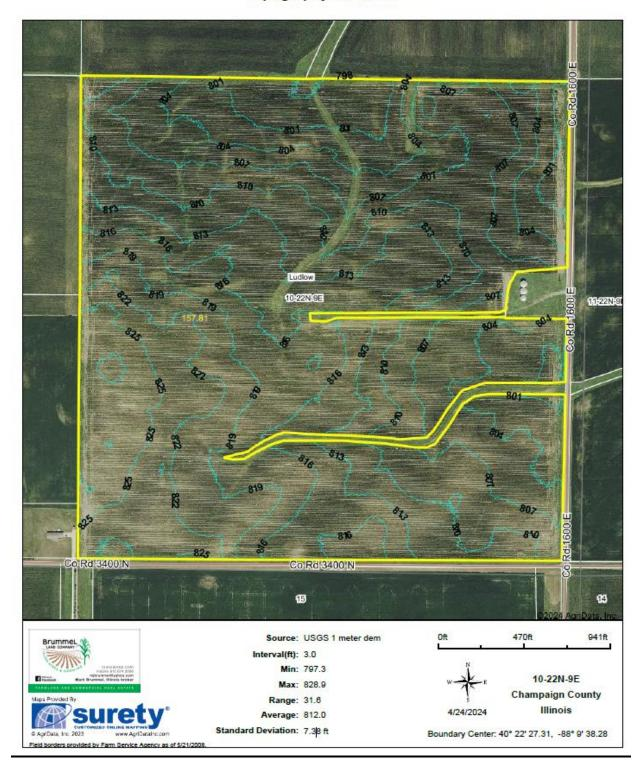






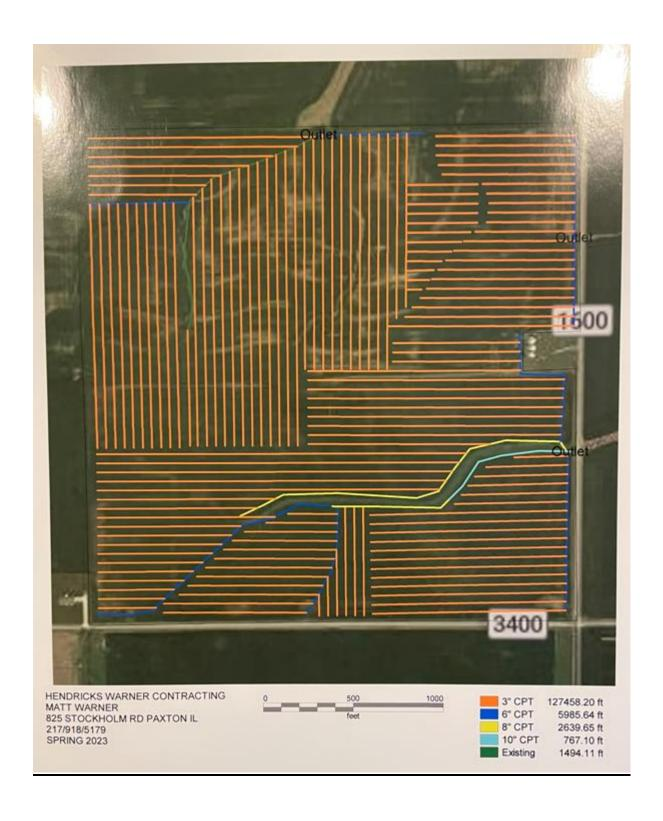
Area Symbol: IL019. Soil Area Version: 18											
Area Sym	nbol: ILU19, Soil Area V	ersion: '	18								
Code	Soil Description	Acres	Percent of field	II. State Productivity Index Legend	Subsoil rooting a	Com Bu/A	Soybeans Bu/A	Wheat Bu/A	Oats Bu/A b	Crop productivity index for optimum management	*n NCCPI Soybeans
**14682	Elliott silty clay loam, 2 to 4 percent slopes, eroded	56.69	35.9%		FAV	**158	**51	**64	**82	**118	43
**232A	Ashkum silty clay loam, 0 to 2 percent slopes	55.53	35.2%		FAV	**170	**56	**65	**85	**127	60
**22382	Varna silt loam, 2 to 4 percent slopes, eroded	23.96	15.2%		FAV	**150	**48	**61	**75	**110	58
**146C2	Elliott silty clay loam, 4 to 6 percent slopes, eroded	9.57	6.1%		FAV	**156	**51	"63	**81	**117	38
"'91B2	Swygert silty clay loam, 2 to 4 percent slopes, eroded	6.71	4.3%		UNF	**147	**48	"59	**73	**110	45
481A	Raub silt loam, non- densic substratum, 0 to 2 percent slopes	2.83	1.8%		FAV	183	58	73	102	134	80
"223D3	Varna silty day loam, 6 to 12 percent slopes, severely eroded	2.52	1.6%		FAV	**133	**43	"54	**66	**98	42
Weighted Average							52.2	63.6	81.7	119.5	*n 51.7

Topography Contours






The tile appears on this Google Earth image Image © 2024 Airbus County Rd 3400 N d-3400 N Google Earth Imagery Date: 3/21/2024 40°22'23.14" N 88°09'35.15" W elev 814 ft eye alt 4677 ft







10 000 acres.com mobile 815 674 3006

mjbrummel@yahoo.com Mark Brummel, Illinois broker

FARMLAND AND COMMERCIAL REAL ESTATE

^{i i i} This farm information is offered by Brummel Land Company, information is believed accurate but not warranted. Lines are drawn using online tools and are approximate.